# Mapping Ottoman Epirus: Region, Power, and Empire


Ali Yaycıoğlu (Stanford University), Antonis Hadjikyriacou (Panteion University), Fatma Öncel (Sabancı University), Erik Steiner (Stanford University)

https://mapoe.stanford.edu/


## **Project Summary**

How do networks of power and different forms of connections bring different regions and people under the authority of an Ottoman magnate? The project examines the composition of Tepedelenli Ali Pasha's sphere of influence in Epirus (Western Greece) using textmining and GIS methods to process large amounts of data.

### **Sources**

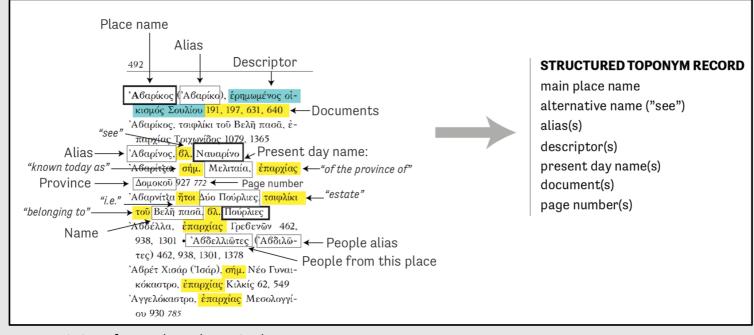


#### Ali Pasha's Greek Archive



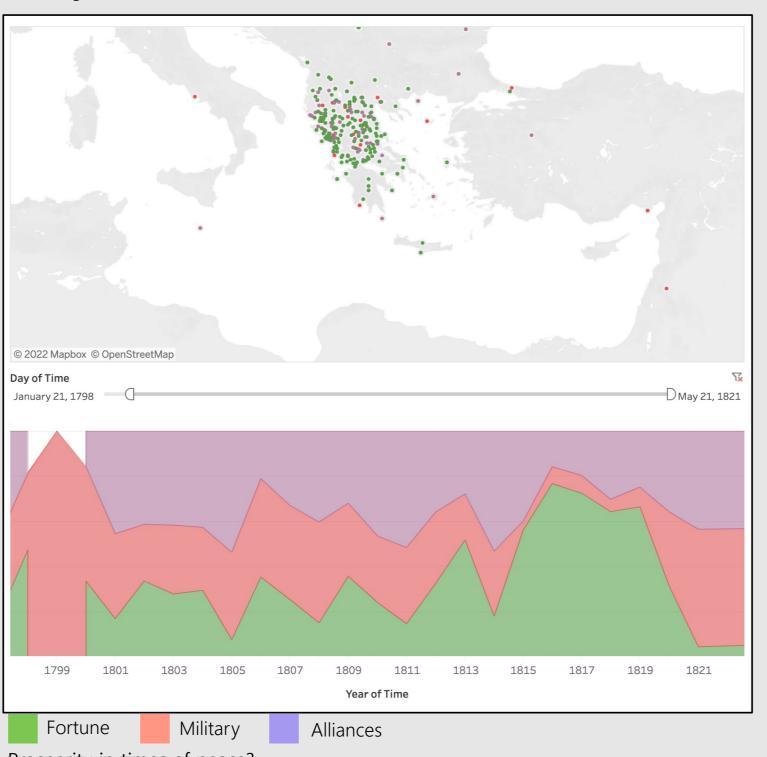
Ali Pasha's probate register collection from Ottoman Archives

## **Gazetteer-building**



Text-mining from the place-index

## **Analysis**



Prosperity in times of peace?

Locations from and to of correspondence sategorised by topic (map) and distribution over time (graph)

