
# Environment, Economy, and Landscape in the Cypriot longue durée

Antonis Hadjikyriacou (Panteion University), Christos Chalkias, Christoforos Vradis, Evangelos Papadias (Harokopio University)

## **Project Summary**

How did the environment, economy and landscape of Cyprus change over a period of four centuries? The project combines Venetian, Ottoman, and British-period censuses and cartographic sources using HGIS tools to examine trends and patterns in the interaction between humans and nature in Cyprus from the sixteenth to the twentieth century.

# Sources



1572 Ottoman fiscal survey

1832/33 Ottoman property survey

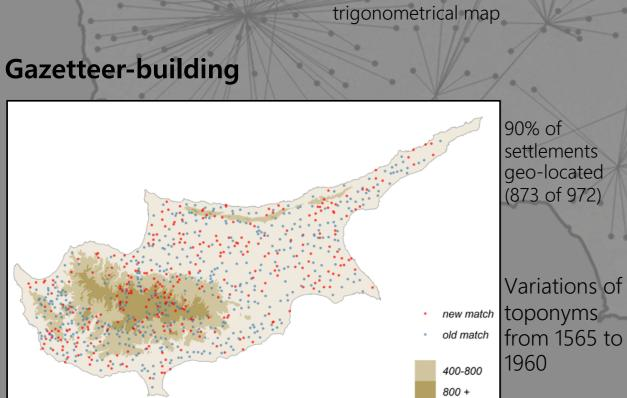
1931 British agricultural census



1542 Attar map



1883 Kitchener trigonometrical map



https://ecoland.hua.gr/

#### The 1832/33 property survey

4 volumes; 1,386 pages; 25,000 people recorded; 1,075 taxonomic categories; 231,903 entries Open-access database at https://cyprus1833.hua.gr

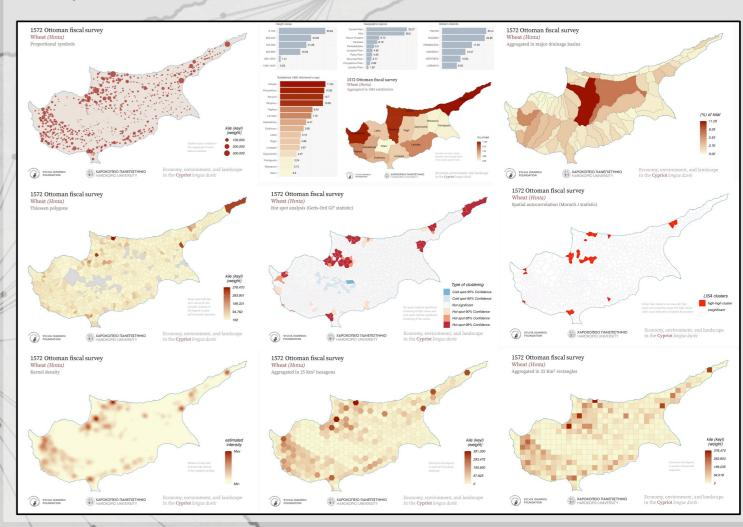
#### **Geo-location**

Approximating the location of abandoned settlements



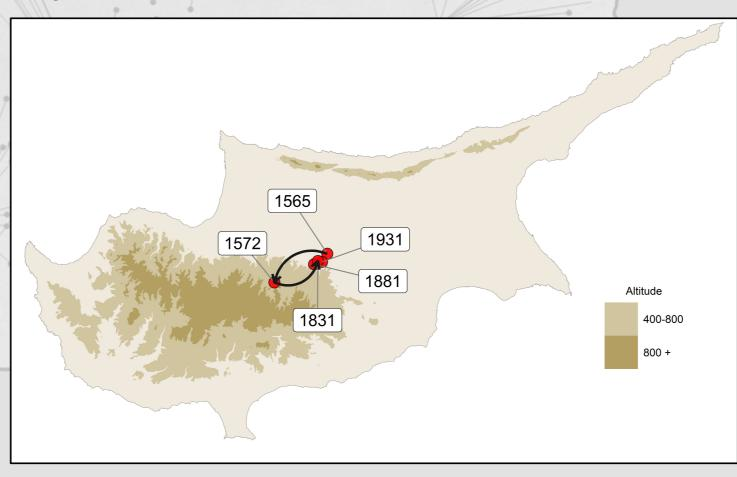
### **Geo-spatial analysis**

Different ways of visualising wheat production according to the 1572 fiscal survey



### **Changes over time**

To the mountains, and back where we started: weighted spatial mean of population, 1565-1931



The proliferation of vines: Spatial distribution of viticulture, 1572-1931

